ABSI SCIENCE UPDATE

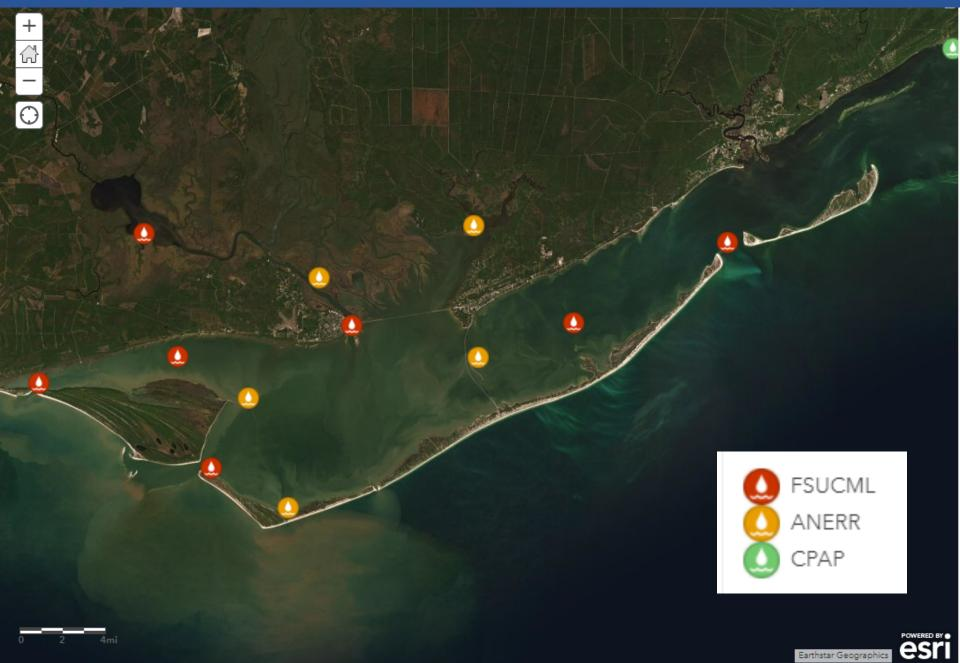
Sandra Brooke Ph.D. ABSI Project Lead Research Faculty, FSUCML



JANUARY 13, 2021

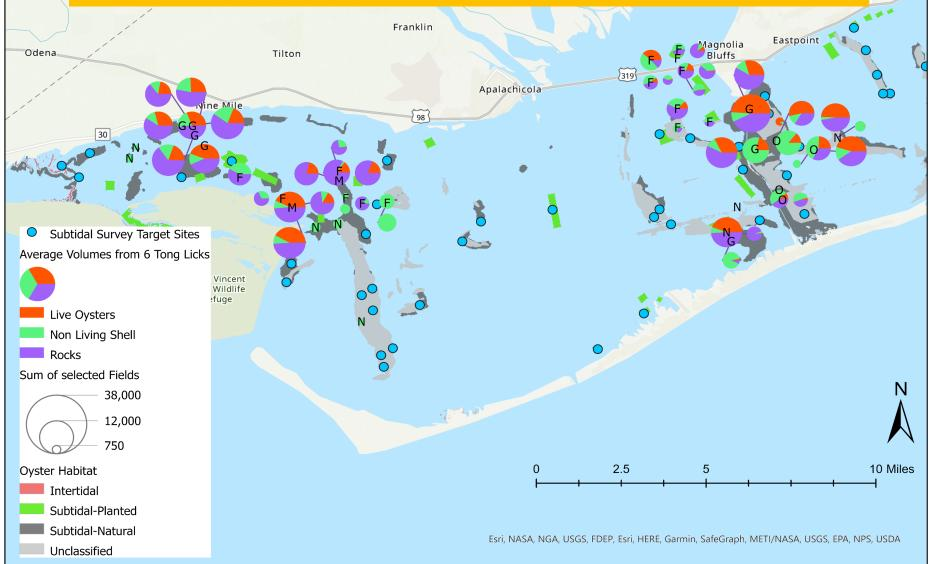


Map of deployed YSI dataloggers



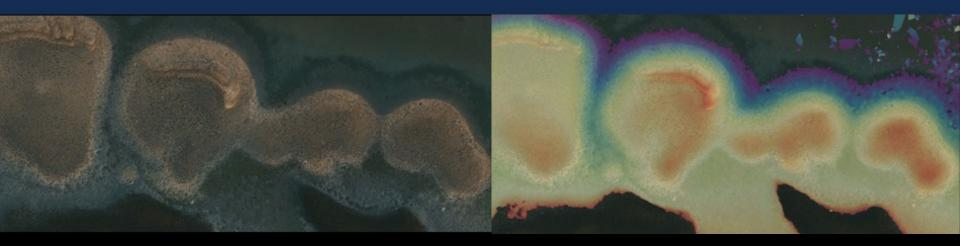
SUB~TIDAL SAMPLING

CALIBRATE TONGING DATA WITH SCUBA DATA TO CREATE DENSITY ESTIMATES



Intertidal Habitat Monitoring





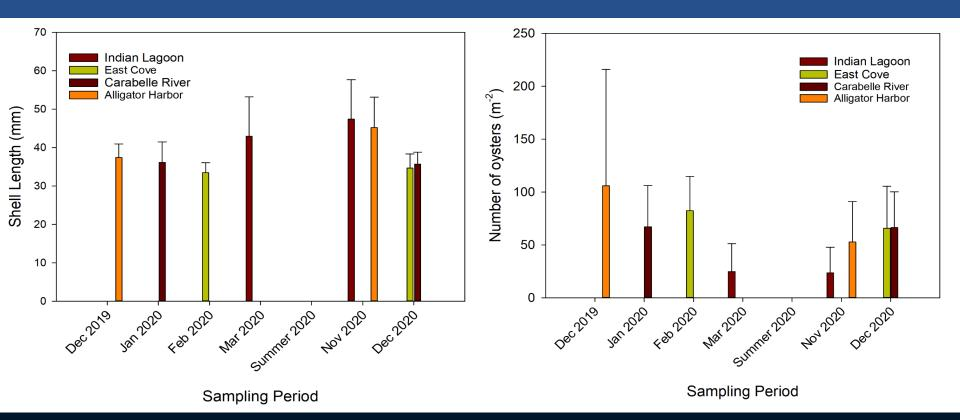
Calibrate Drone data with field data to increase accuracy of population density



Inter-tidal monitoring data from 2020

Shell Length (mm)

Abundance (m²)



Other studies

GENETIC STUDY:

Samples collected from Apalachicola Bay, collections needed from elsewhere Processing begins this month

FOOD WEB STUDY Dry season samples collected and partially processed Wet season samples will be collected in the spring

HYDRODYNAMIC MODELS Watershed model ~ developing flow scenarios but need input on estuarine metrics

Bay flow models- model framework in development, will be running scenarios in a month or so

Questions?

Lynne Buchanan