



AUGUST 18, 2021

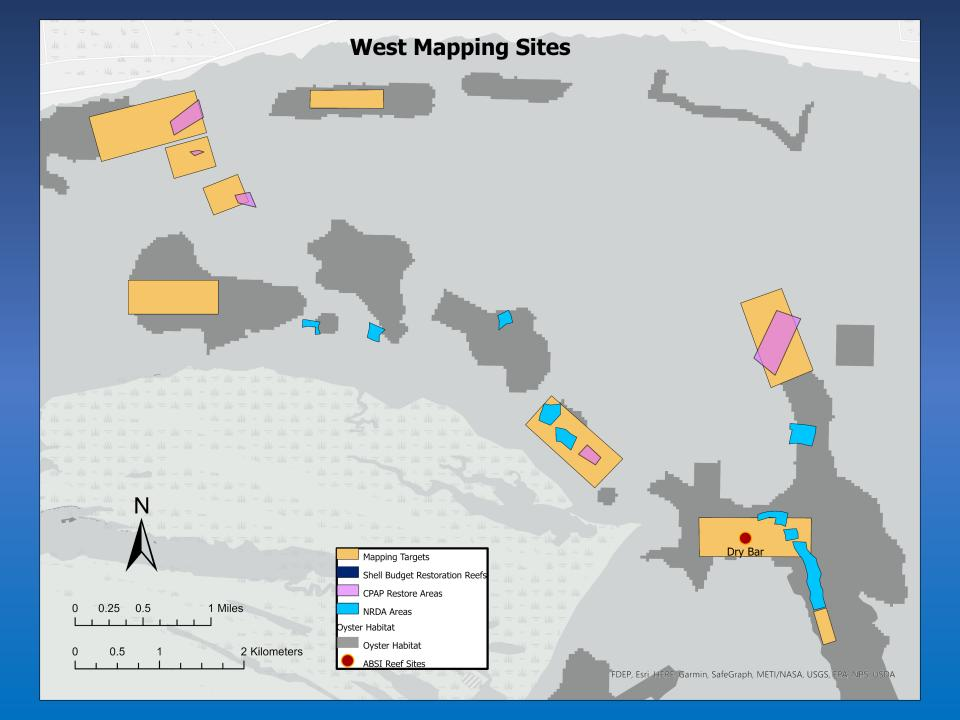



#### Mapping

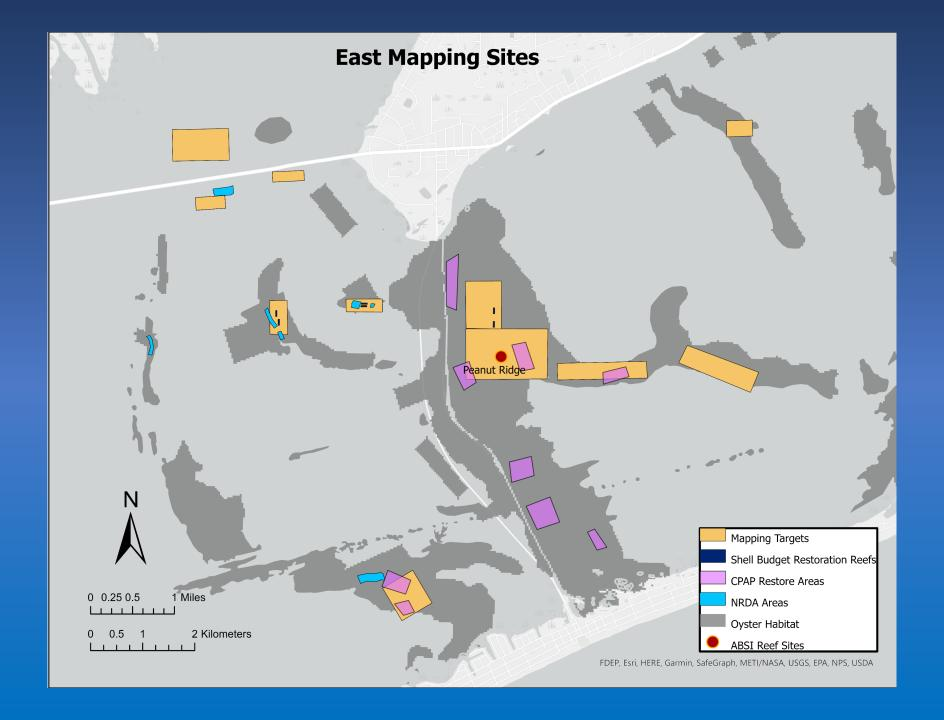
## NOARC National Oceans and Applications Research Center




- 1600 acres mapped at low resolution using an Autonomous survey vehicle that takes simultaneous sonar and depth data with overlapping swaths
- ➤ 400 acres to be mapped at high resolution (5cm)

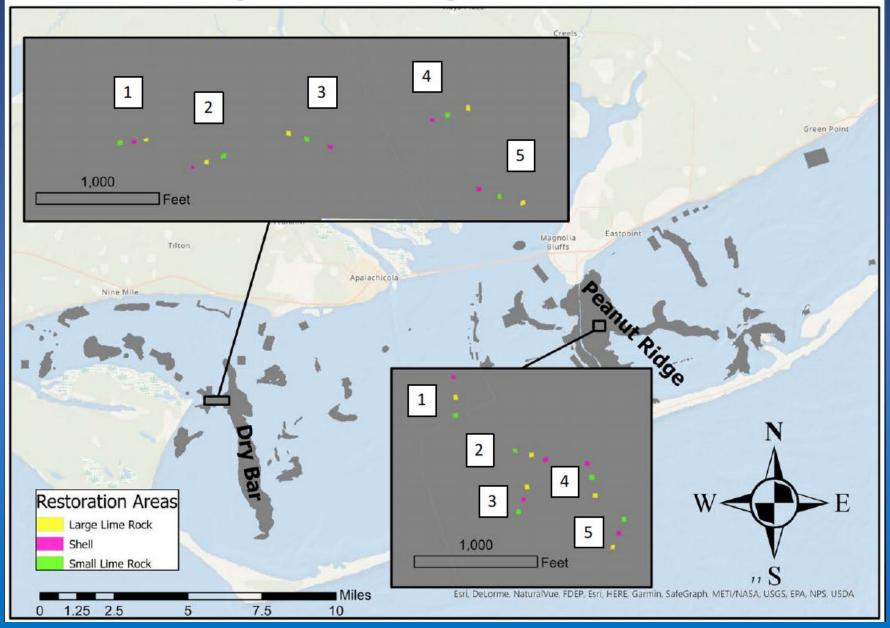









#### **ABSI Experimental Oyster Restoration Sites**




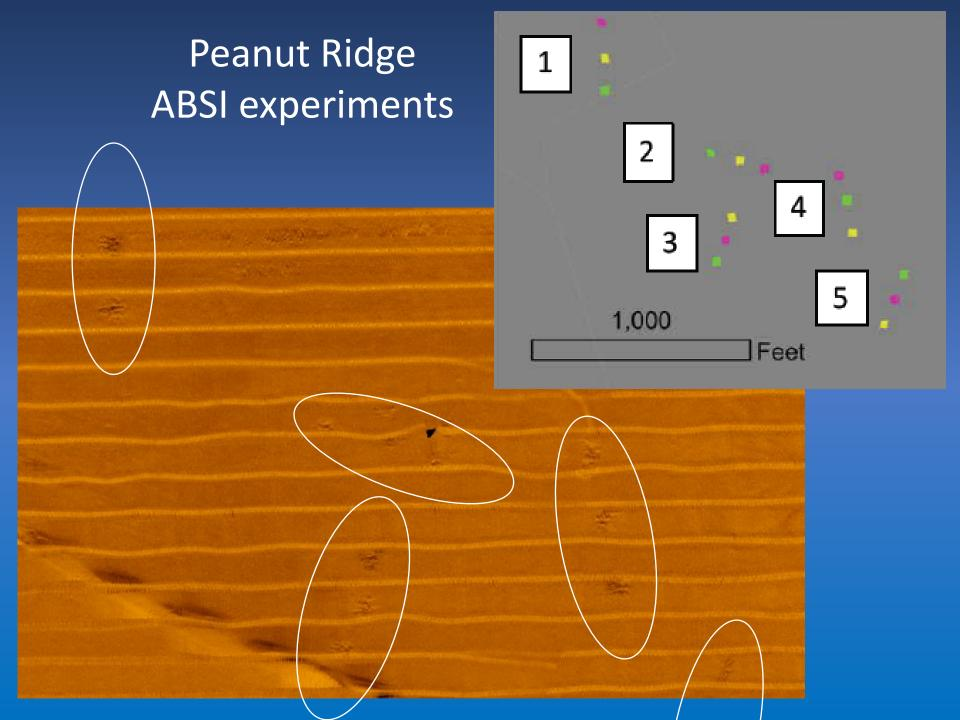
### Dry Bar ABSI experiments



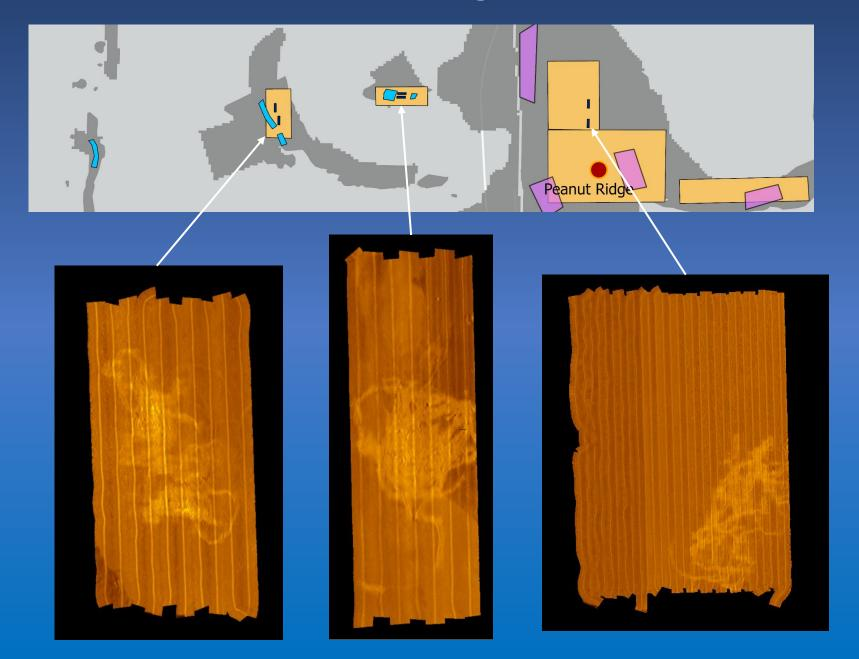


### Dry Bar ABSI experiments

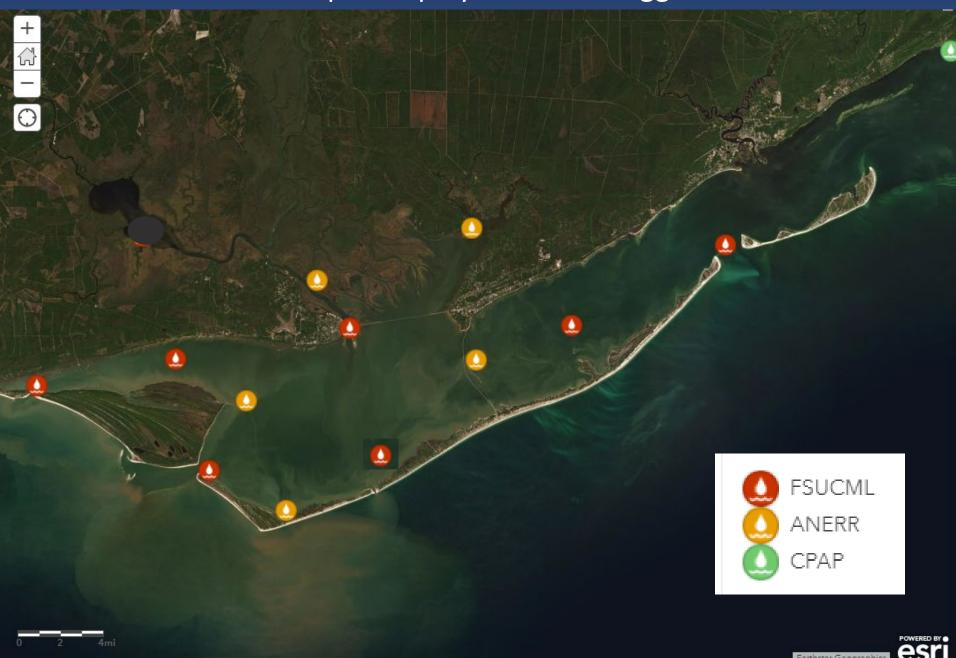




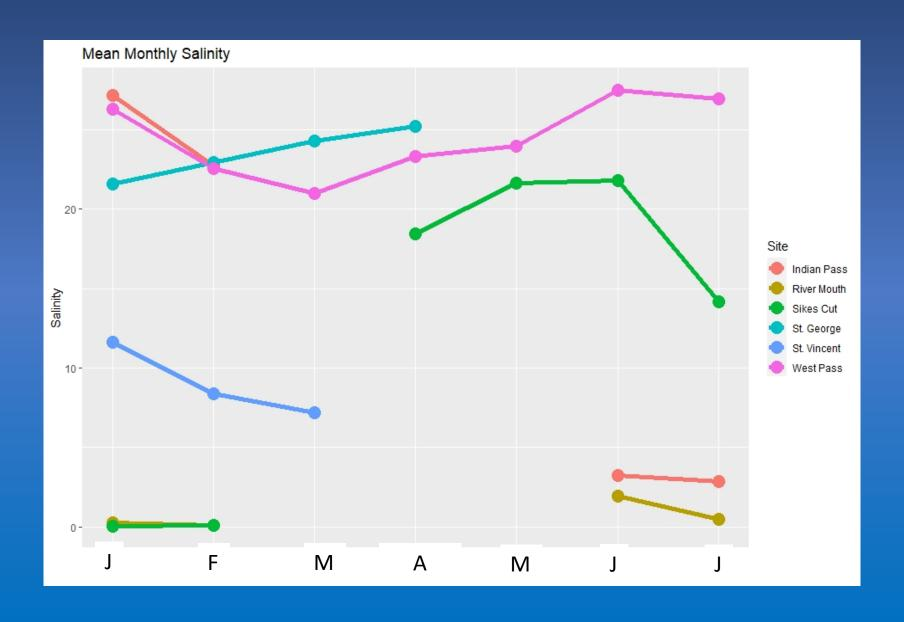
### FWC cultching, 2021



#### Map of deployed YSI dataloggers

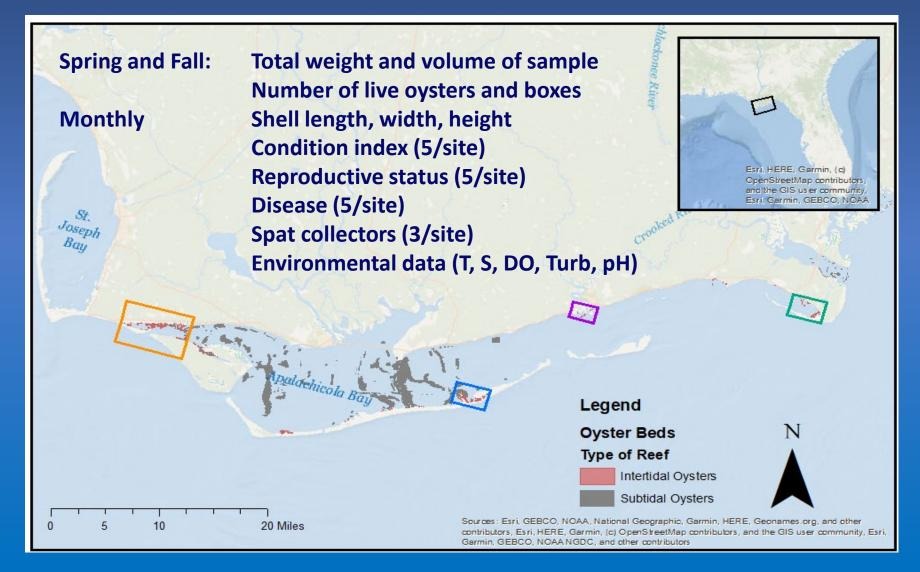


#### In situ environmental measurements

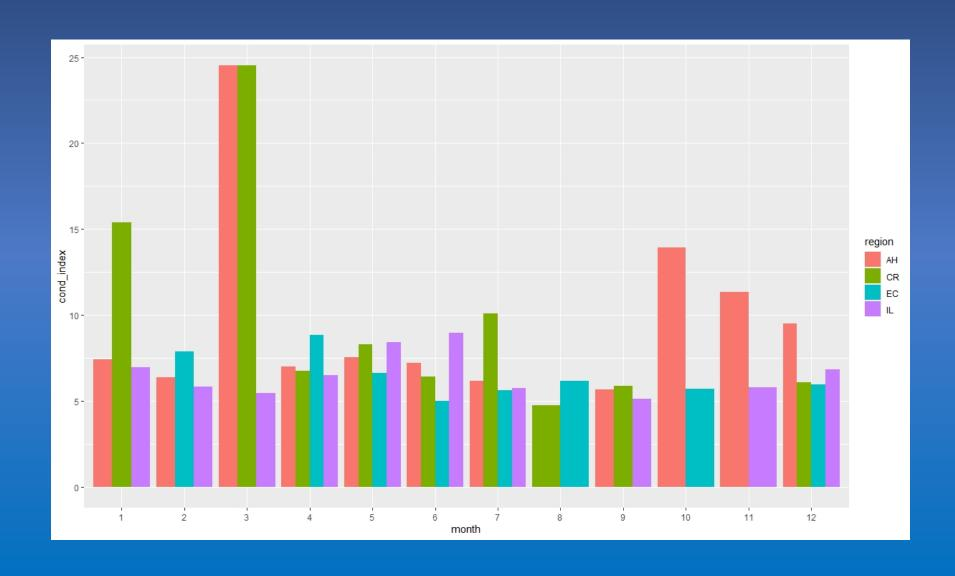


#### Inter-tidal oyster populations

Indian Lagoon, East Cove, Carabelle, Alligator Harbor Five x 0.25 m<sup>2</sup> quadrats per site



## Intertidal sampling Condition Index



# Intertidal sampling Height: Weight

